

Beaufort County Public Works Stormwater Infrastructure Project Summary

Project Summary: Pond Maintenance

Burton Wells Complex, Turtle Lane, Bluffton Parkway Highway 170, Mill Creek, Beaufort County Admin Pond

Narrative Description of Project:

Removed debris from perimeter of pond. Cleaned out (1) catch basin. Dewatered pond to safe elevation. Handseeded for erosion control.

2020-321 / Pond Maintenance	Labor	Labor	Equipment	Material	Contractor	Indirect	Total
	Hours	Cost	Cost	Cost	Cost	Labor	Cost
AUDIT / Audit Project	1.0	\$21.79	\$0.00	\$0.00	\$0.00	\$0.00	\$21.79
HAND / HANDSEEDED	10.0	\$229.90	\$141.60	\$174.09	\$0.00	\$0.00	\$545.59
HAUL / Hauling	50.0	\$1,086.07	\$664.52	\$157.32	\$0.00	\$467.46	\$2,375.37
PM / Ponds - Maintenance	234.0	\$5,855.58	\$1,452.65	\$463.03	\$0.00	\$1,968.80	\$9,740.06
2020-321 / Pond Maintenance Sub Total	295.0	\$7,193.34	\$2,258.77	\$794.44	\$0.00	\$2,436.26	\$12,682.80
Grand Total	295.0	\$7,193.34	\$2,258.77	\$794.44	\$0.00	\$2,436.26	\$12,682.80

Before

(No Picture Available)

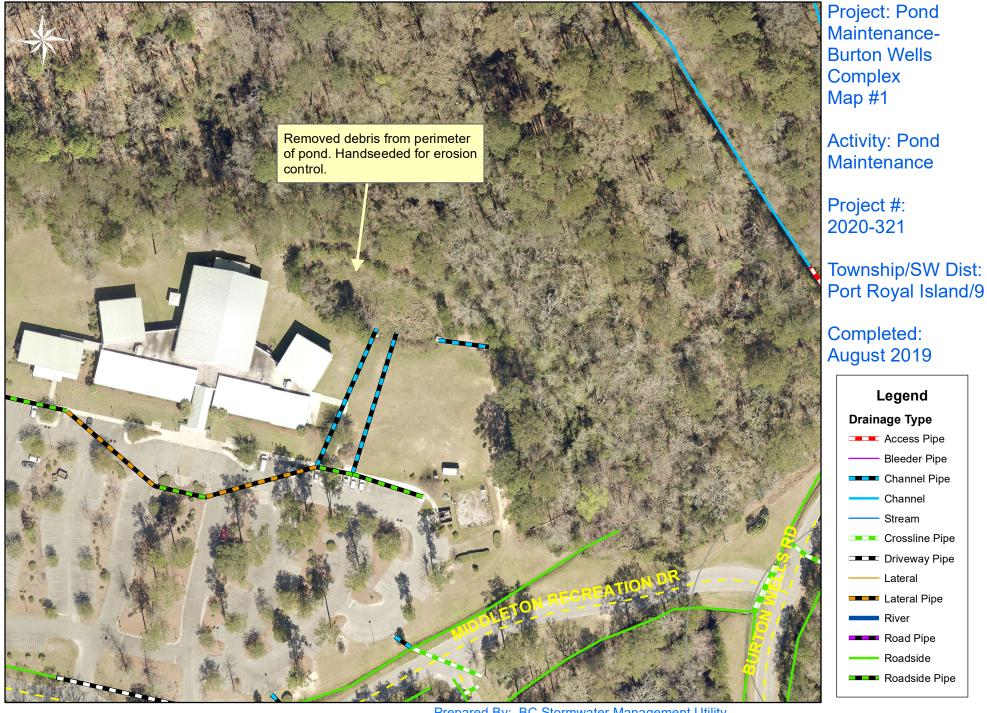
During

After



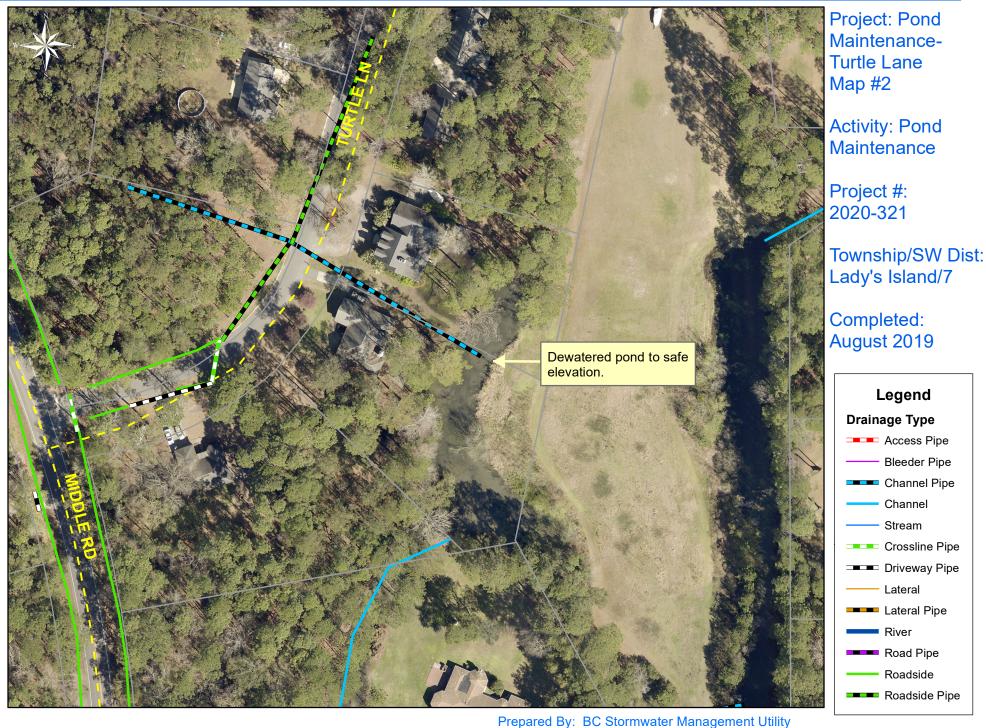


Activity: Pond Maintenance Duration: 07/25/19-08/21/19



0 25 50 100 150 200 Feet 1 inch = 110 feet

Prepared By: BC Stormwater Management Utility Date Print:02/03/20 File:C:\project summaries map/Pond Maintenance- Burton Wells Complex Map #1_2020-321



0 20 40 80 120 160 Feet 1 inch = 94 feet

Prepared By: BC Stormwater Management Utility Date Print:02/03/20 File:C:\project summaries map/Pond Maintenance- Turtle Lane Map #2_2020-321



1 inch = 130 feet

120

30 60

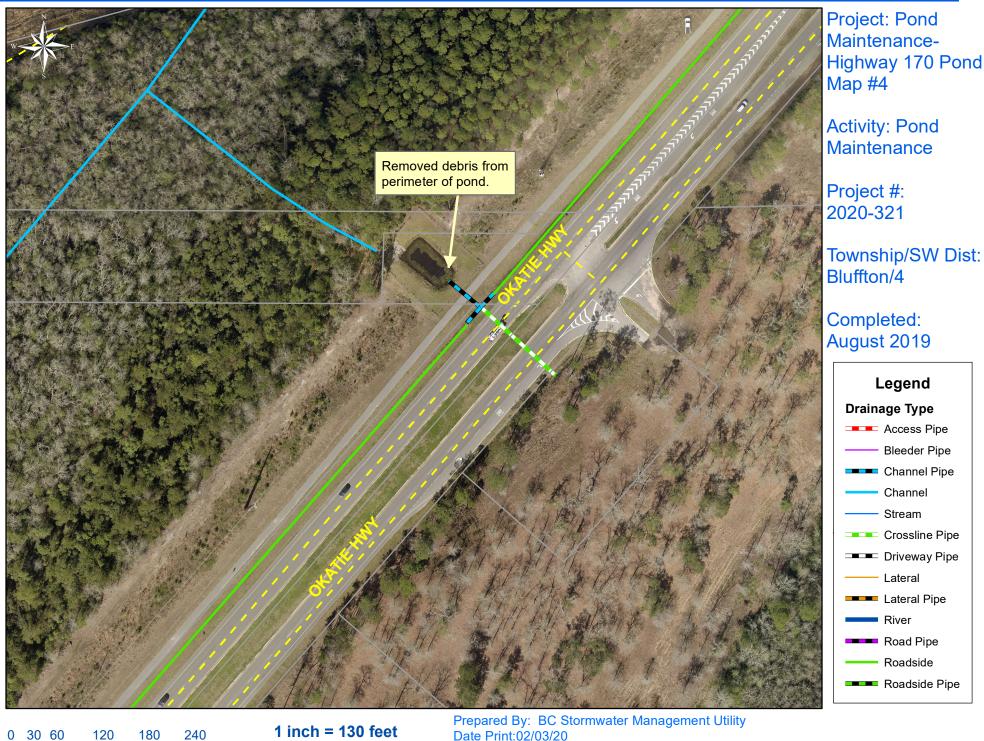
0

180

240

Feet

Prepared By: BC Stormwater Management Utility Date Print:02/03/20 File:C:\project summaries map/Pond Maintenance- Bluffton Parkway Pond Map #3_2020-321



1 inch = 130 feet

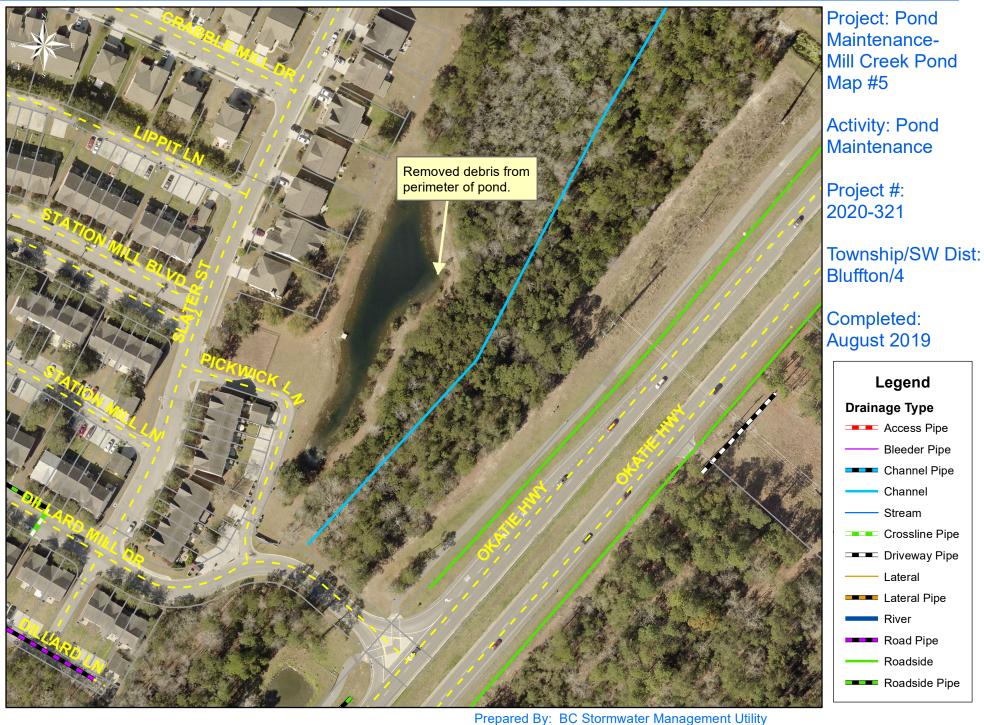
30 60

0

180

Feet

Date Print:02/03/20 File:C:\project summaries map/Pond Maintenance- Highway 170 Pond Map #4_2020-321



1 inch = 130 feet

120

30 60

0

180

240

Feet

Prepared By: BC Stormwater Management Utility Date Print:02/03/20 File:C:\project summaries map/Pond Maintenance- Mill Creek Pond Map #5_2020-321